## **Owasco Lake Watershed 2017 Roadside Ditch Assessment**



The information included in this assessment was collected between late June and early July 2017. It reflects only a percentage of roadway ditches throughout the watershed that have been recently cleaned and have no visible

management practices and/or have not been re-vegetated. The Inspection Program will continue to monitor these ditch segments for stabilization while others are being identified. Ditches that have been disturbed during 2017 and are experiencing erosion due to high water velocities and instability will also be scrutinized.

The goal of this effort is to provide awareness to each town, county, and state jurisdiction, throughout the watershed, to:

- 1. Ascertain the total linear mileage of exposed/eroding ditches,
- 2. Encourage each jurisdiction to perform good housekeeping on roadside conveyance systems, and 3.Reduce sediment and nutrient loads to Owasco Lake

10

5

1

10

5

1

15

10

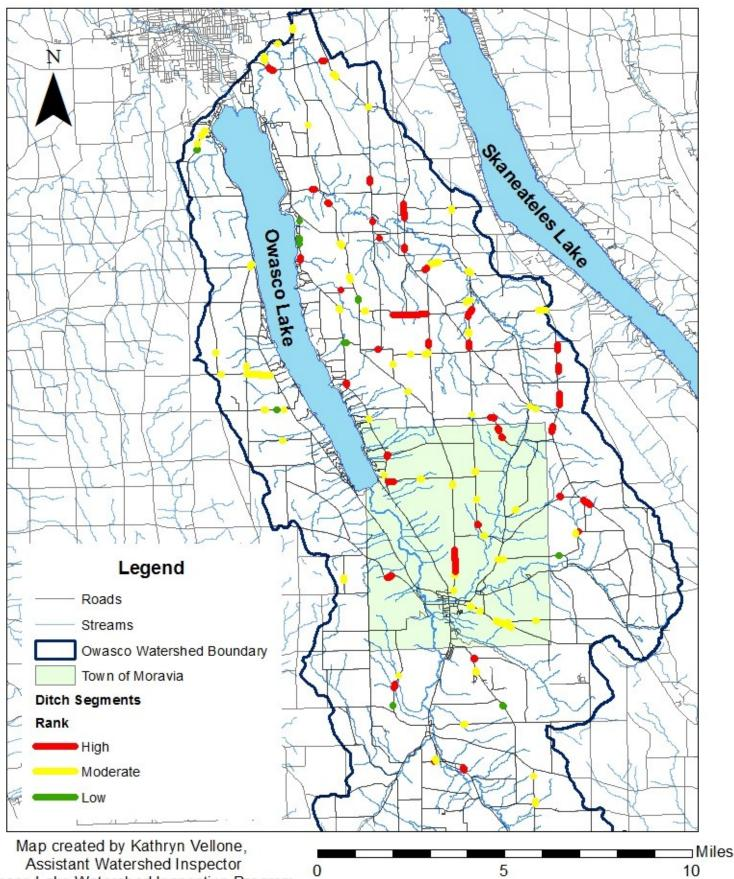
<u>Criteria for Ranking Sites</u> Direct Connection or proximity to a stream			
Percent Vegetation 0-25%			
26-50%			
51-75%			
76-100%			
<b>Level of erodibility</b> High			
Moderate			
Low			
Bank slope Steep Grade			
Moderate Grade			
Flat			
Linear footage of ditch ≥401 ft			
201-400 ft			
≤200 ft			

<u>Points</u>	Total Points	Rank
10	≤20	Low
15		
10	21-39	Moderate
5	40-60	
1	+0.00	High



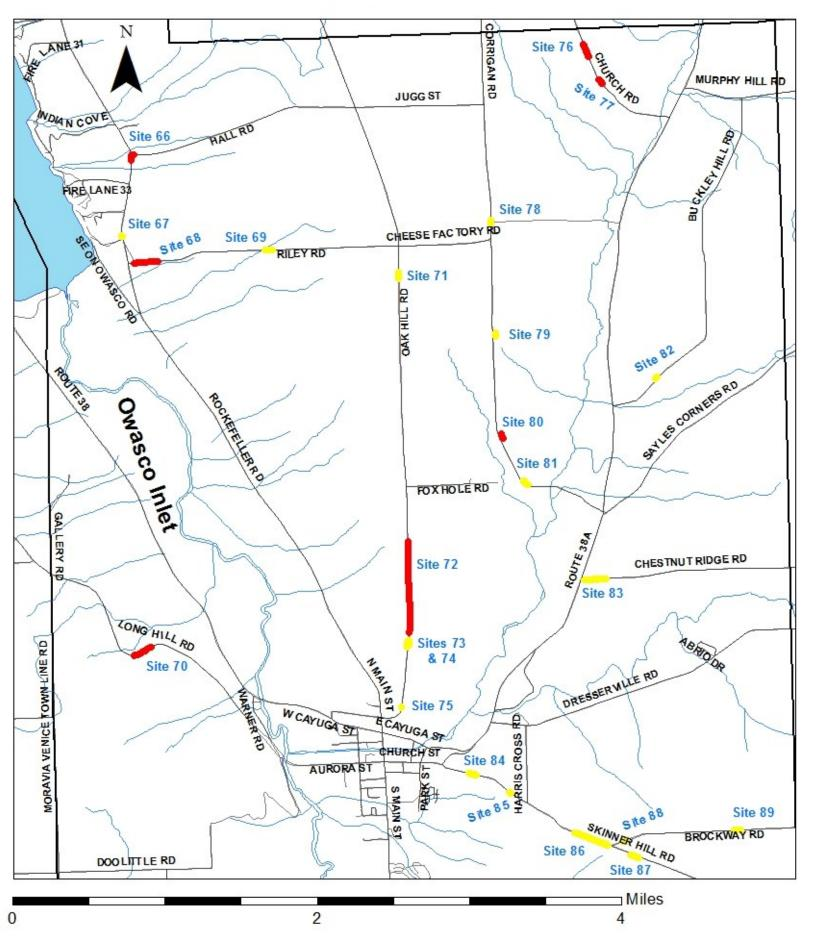
A Trimble GPS unit is used to map different features of the ditches, allowing for the Inspection Program to categorize the level of erodibility and risk of ditch failure

## Road Ditch Assessment Sites in the Owasco Lake Watershed (Summer 2017)



Owasco Lake Watershed Inspection Program September 5, 2017

## Road Ditch Assessment Sites in Moravia (Cayuga County)








Map Identifier: Site 66 Sub-watershed: Firelane 33 Tributary Road Name: Rockefeller Road Town: Moravia Road Jurisdiction: Cayuga County Highway **Closest Intersection:** Rockefeller Road/Hall Road Direct connection or proximity to a stream?: Yes **Percent Vegetation & Type: 25%** Grasses Level of Erodibility: Moderate Slope of Area: Moderate Grade Length of Ditch: 300 ft Management Recommended: Hydroseeding Resolvability: Moderate

Rank: High (Score = 45) Estimated Cost: \$450

Map Identifier: Site 67 Sub-watershed: Unknown Road Name: Rockefeller Road Town: Moravia **Road Jurisdiction:** Cayuga County Highway **Closest Intersection:** Rockefeller **Road/Angling Road** Direct connection or proximity to a stream?: No **Percent Vegetation & Type: 20%** Grasses Level of Erodibility: Moderate Slope of Area: Moderate Grade Length of Ditch: 50 ft **Management Recommended:** Hydroseeding **Resolvability:** Moderate

Rank: Moderate (Score = 30) Estimated Cost: \$75 Comments: Near Fire Lane 35






Map Identifier: Site 68 Sub-watershed: Owasco Inlet Road Name: Riley Road Town: Moravia Road Jurisdiction: Town of Moravia **Closest Intersection:** Riley Road/ Angling Road Direct connection or proximity to a stream?: No **Percent Vegetation & Type:** 50% Grasses Level of Erodibility: Moderate Slope of Area: Steep Grade Length of Ditch: 800 ft Management Recommended: Hydroseeding **Resolvability:** Simple

Rank: High (Score = 40) Estimated Cost: \$1,200

Map Identifier: Site 69 Sub-watershed: Owasco Inlet Road Name: Riley Road Town: Moravia Road Jurisdiction: Town of Moravia **Closest Intersection:** Riley Road/ **Oak Hill Road** Direct connection or proximity to a stream?: Yes **Percent Vegetation & Type:** 75% Grasses Level of Erodibility: Moderate Slope of Area: Moderate Grade Length of Ditch: 250 ft **Management Recommended:** Hydroseeding **Resolvability:** Simple

Rank: Moderate (Score = 35) Estimated Cost: \$375 Comments: Concrete at bottom of ditch






Map Identifier: Site 70 Sub-watershed: Owasco Inlet Road Name: Long Hill Road Town: Moravia **Road Jurisdiction:** Cayuga County Highway **Closest Intersection:** Long Hill Road/ Warner Road Direct connection or proximity to a stream?: Yes Percent Vegetation & Type: 60% Grasses Level of Erodibility: Moderate Slope of Area: Steep Grade Length of Ditch: 700 ft **Management Recommended: Hydroseeding Resolvability:** Moderate

Rank: High (Score = 45) Estimated Cost: \$1,050 Comments: Solid rock at bottom of ditch

Map Identifier: Site 71 Sub-watershed: Decker Creek Road Name: Oak Hill Road Town: Moravia **Road Jurisdiction:** Cayuga County Highway **Closest Intersection:** Oak Hill Road/ **Cheese Factory Road** Direct connection or proximity to a stream?: No Percent Vegetation & Type: 5% Grasses Level of Erodibility: Moderate Slope of Area: Moderate Grade Length of Ditch: 200 ft **Management Recommended: Hydroseeding Resolvability:** Simple

Rank: Moderate (Score = 35) Estimated Cost: \$300





Map Identifier: Site 72 Sub-watershed: Owasco Inlet Road Name: Oak Hill Road Town: Moravia Road Jurisdiction: Cayuga County Highway **Closest Intersection:** Oak Hill Road/ North Main Street Direct connection or proximity to a stream?: No Percent Vegetation & Type: 50% Woody Shrubs Level of Erodibility: High Slope of Area: Steep Grade Length of Ditch: 3,150 ft Management Recommended: Rock Armor **Resolvability:** Moderate

Rank: High (Score = 50) Estimated Cost: \$4,725


Map Identifier: Site 73 Sub-watershed: Owasco Inlet Road Name: Oak Hill Road Town: Moravia **Road Jurisdiction:** Cayuga County Highway **Closest Intersection:** Oak Hill Road/ North Main Street Direct connection or proximity to a stream?: No **Percent Vegetation & Type:** 5% Grasses Level of Erodibility: High Slope of Area: Moderate Grade Length of Ditch: 150 ft Management Required: Rock Armor **Resolvability:** Moderate

Rank: Moderate (Score = 35) Estimated Cost: \$225 Comments: Post-storm damage



Map Identifier: Site 74 Sub-watershed: Owasco Inlet Road Name: Oak Hill Road Town: Moravia Road Jurisdiction: Cayuga County Highway **Closest Intersection:** Oak Hill Road/North Main Street Direct connection or proximity to a stream?: No **Percent Vegetation & Type:** 0% Level of Erodibility: Moderate Slope of Area: Moderate Grade Length of Ditch: 250 ft **Management Recommended:** Hydroseeding Resolvability: Simple

Rank: Moderate (Score = 35) Estimated Cost: \$375 Comments: Ditch split into several segments



Map Identifier: Site 75 Sub-watershed: Owasco Inlet Road Name: Oak Hill Road Town: Moravia Road Jurisdiction: Cayuga County Highway **Closest Intersection:** Oak Hill Road/North Main Street Direct connection or proximity to a stream?: No Percent Vegetation & Type: 60% Grasses Level of Erodibility: Moderate Slope of Area: Steep Grade Length of Ditch: 50 ft **Management Recommended: Hydroseeding** Resolvability: Simple

Rank: Moderate (Score = 30) Estimated Cost: \$75 Comments: Culvert in deteriorating condition





Map Identifier: Site 76 Sub-watershed: Decker Creek Road Name: Church Road Town: Moravia Road Jurisdiction: Town of Moravia **Closest Intersection:** Church Road/State Route 38A Direct connection or proximity to a stream?: Yes **Percent Vegetation & Type:** 70% Grasses Level of Erodibility: Moderate Slope of Area: Moderate Grade Length of Ditch: 500 ft Management Recommended: **Hydroseeding Resolvability:** Simple

Rank: High (Score = 40) Estimated Cost: \$750

Map Identifier: Site 77 Sub-watershed: Decker Creek Road Name: Church Road Town: Moravia Road Jurisdiction: Town of Moravia **Closest Intersection:** Church Road/State Route 38A Direct connection or proximity to a stream?: Yes Percent Vegetation & Type: 50% Woody Shrubs Level of Erodibility: High Slope of Area: Moderate Grade Length of Ditch: 200 ft Management Recommended: **Rock Armor Resolvability:** Difficult

Rank: High (Score = 40) Estimated Cost: \$300





Map Identifier: Site 78 Sub-watershed: Decker Creek Road Name: Jugg Street Town: Moravia Road Jurisdiction: Cayuga County Highway **Closest Intersection:** Jugg Street/ **Decker Hill Road** Direct connection or proximity to a stream?: Yes Percent Vegetation & Type: 80% Grasses Level or Erodibility: Low Slope of Area: Moderate Grade Length of Ditch: 150 ft Management Recommended: Hydroseeding **Resolvability:** Simple

Rank: Moderate (Score = 22) Estimated Cost: \$225

Map Identifier: Site 79 Sub-watershed: Decker Creek Road Name: Jugg Street Town: Moravia Road Jurisdiction: Cayuga County Highway **Closest Intersection:** Jugg Street/ **Cheese Factory Road** Direct connection or proximity to a stream?: Yes Percent Vegetation & Type: 30% Grasses Level of Erodibility: Moderate Slope of Area: Moderate Grade Length of Ditch: 150 ft Management Recommended: Hydroseeding **Resolvability:** Moderate

Rank: Moderate (Score = 35) Estimated Cost: \$225 Comments: Gravel at bottom of ditch